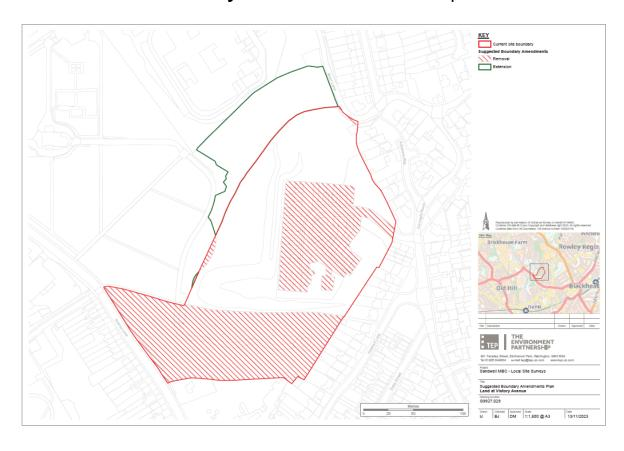
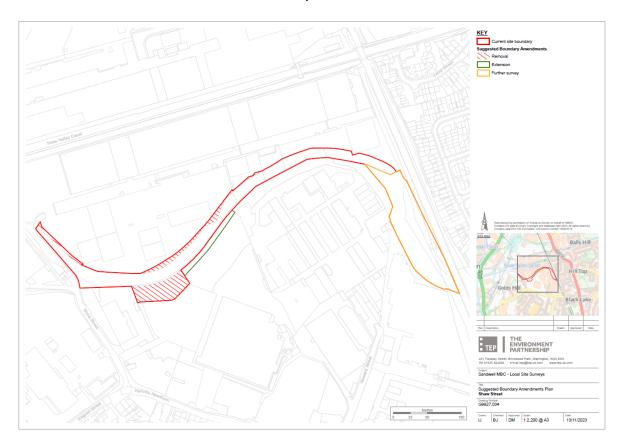
Appendix A - Site Plan.

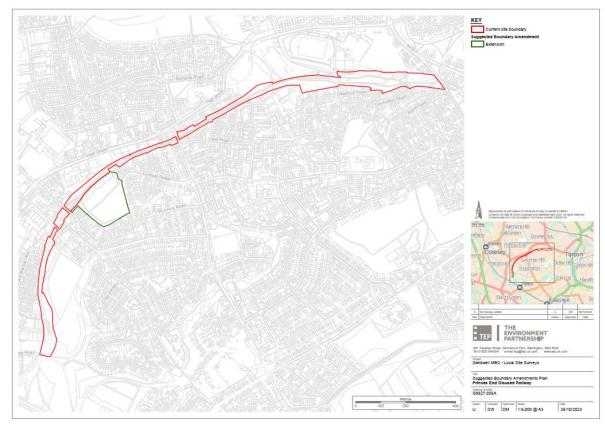
Plan 1- Land at Victory Avenue - Extension and part deletion to SLINC.



Plan 2 - **Shaw Street -** Extension, part deletion to SINC and further survey.



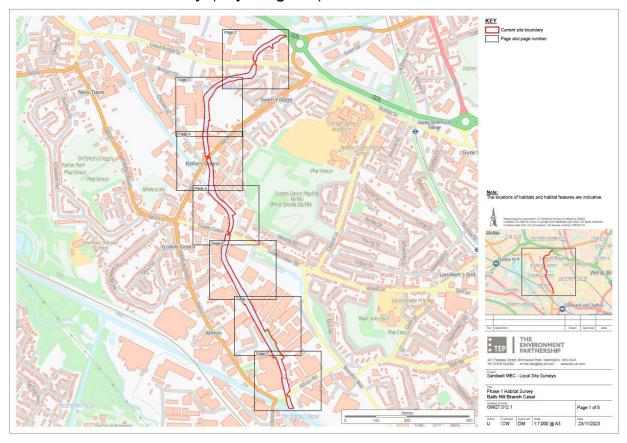
Plan 3 - Princes End Disused Railway - Extension to SLINC.



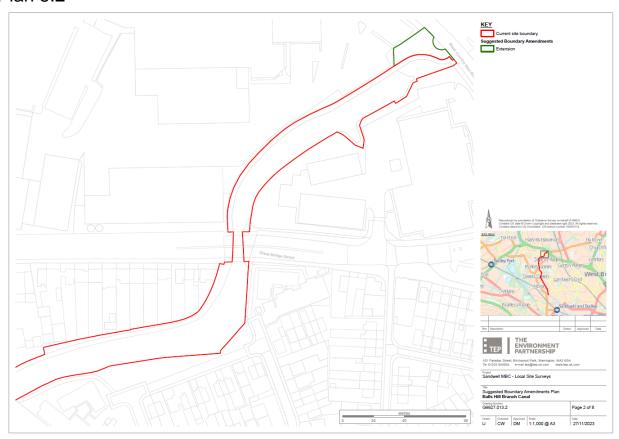
Plan 4 - **Darby End Disused Railway -** Part deletion of SLINC and further survey



Plan 5.1 - **Balls Hill Branch Canal-** Extension & part deletion of SLINC and further survey (key diagram).



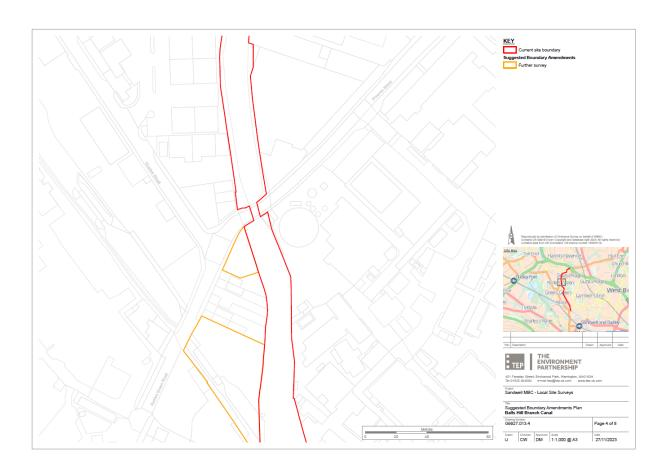
Plan 5.2



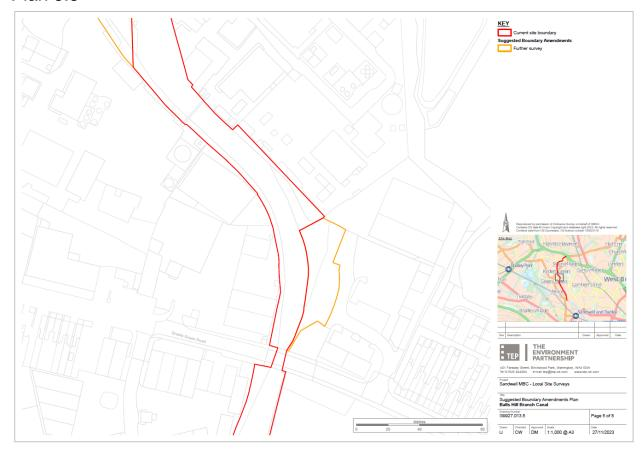
Plan 5.3



Plan 5.4



Plan 5.5



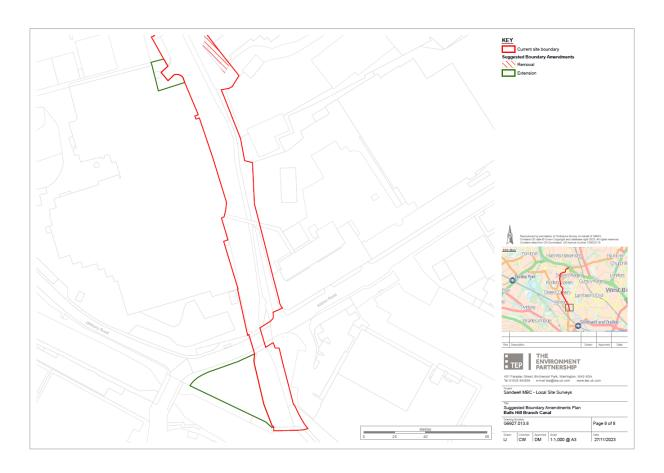
Plan 5.6



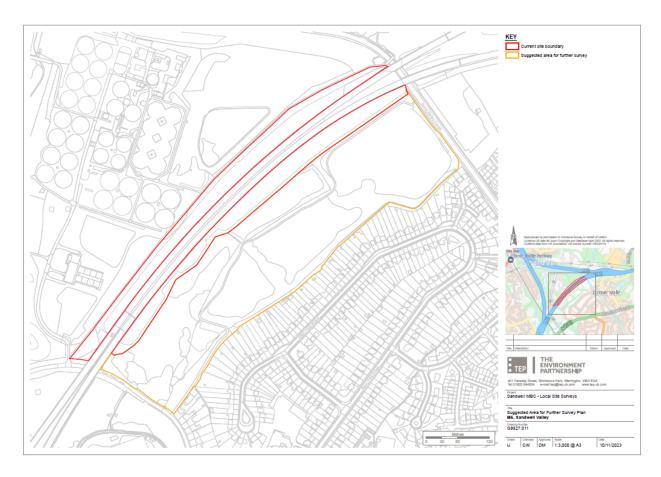
Plan 5.7



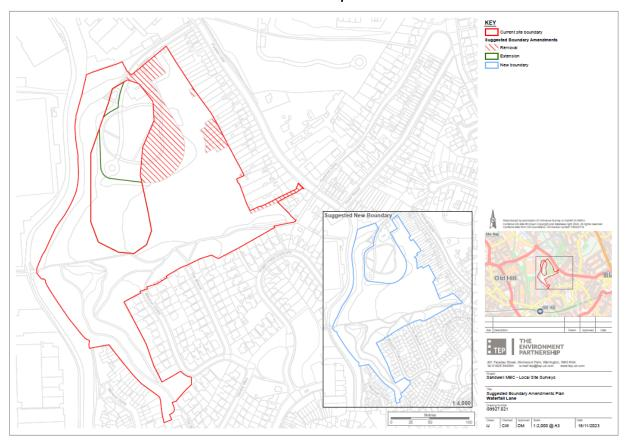
Plan 5.8



Plan 6 - **M5 Embankment –** Reaffirm SLINC evaluation.



Plan 7 - Waterfall Lane – Extension & part deletion of SINC.



Plan 8 - Land off Factory Road - Reconfirm SLINC evaluation.

